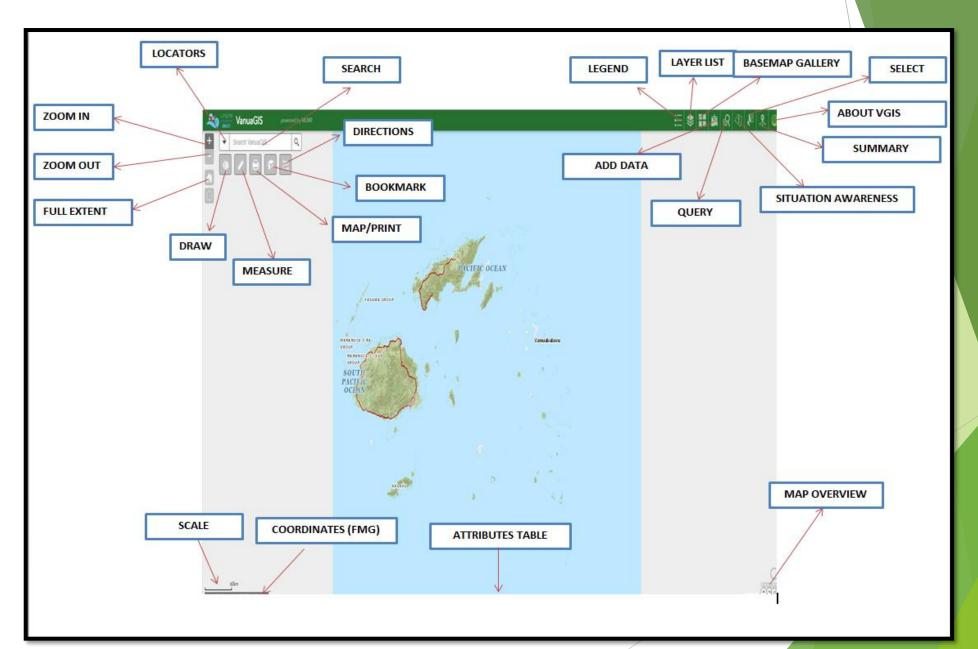
Fiji Integrated Geospatial Information Management

- National Development Plan (5 (2017-2022) 20-year)
 - ► National land register
 - Land use master plan land use information system
 - Hazard map potential hazards, damage assessment (flood, tsunami, sea level rise, cyclone)
 - ► Resource map potential for economic activities

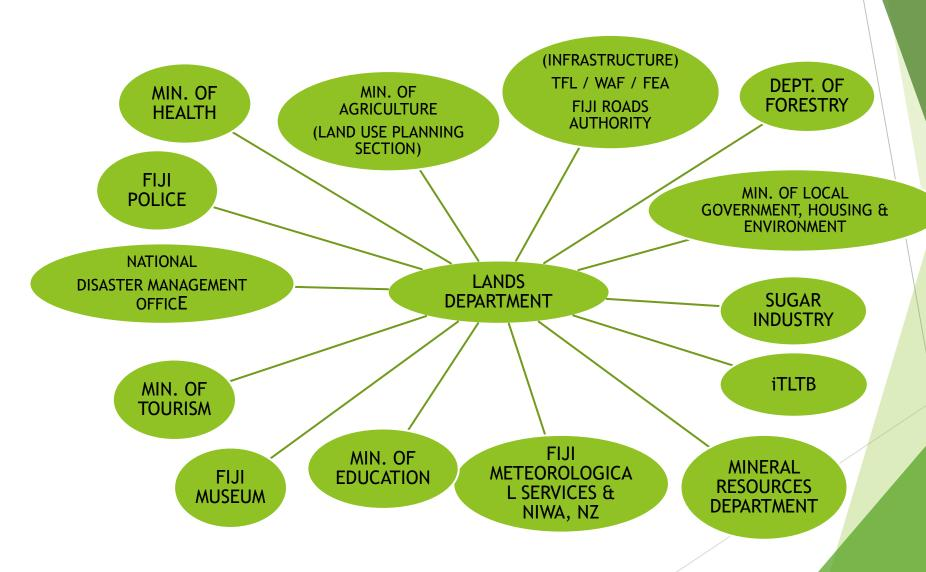
Vanua (Country) GIS - Capabilities



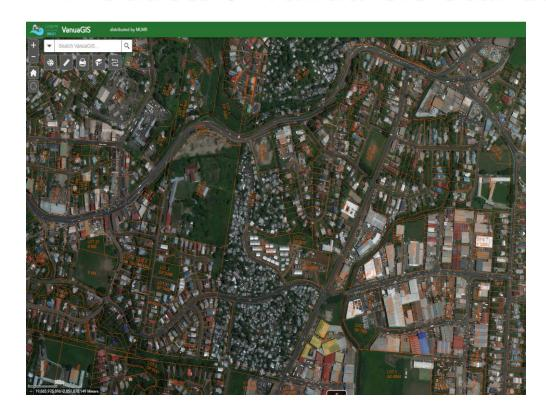
Fiji Geospatial Information Management Strategy - FGIMS (2017 - 2022)

- Support of Fiji Geospatial Information Management Council (FGIMC) and Cabinet.
- Strategy has elements from the Integrated Geospatial Information Framework
- ▶ 5 strategic goals governance, data, access, interoperability, development.
- ▶ 5 working groups to meet the objectives of the FGIMS
- ► FGIMC adopted the Fundamental Data themes by UNGGIM

VanuaGIS (CountryGIS)- Spatial Data Central Hub for Government

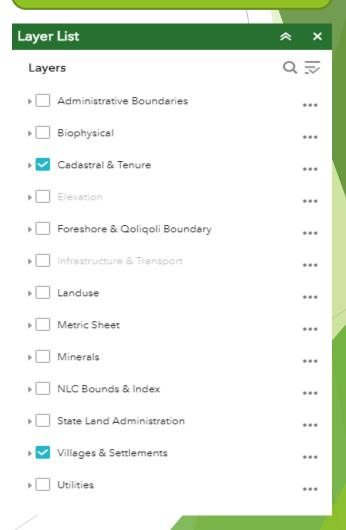


Products: Vanua GIS Standard

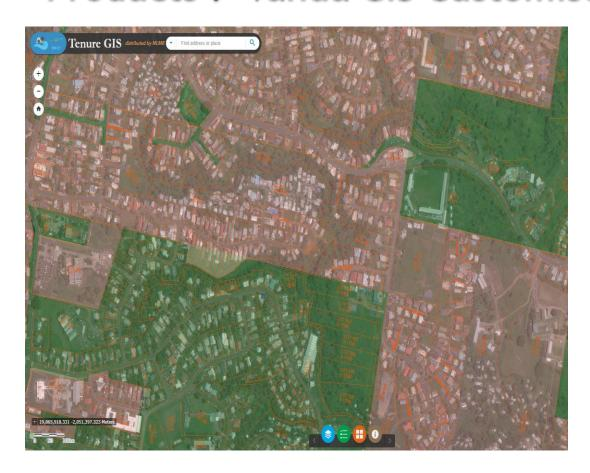


- ✓ Government Ministries
- √ Council Members

Standard: Land Use App

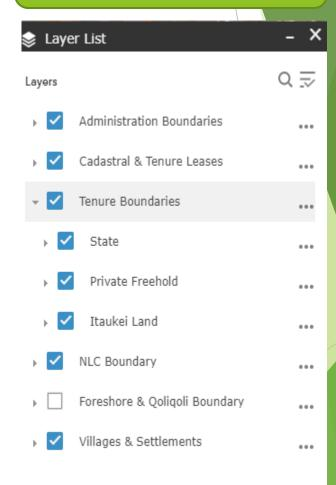


Products: Vanua GIS Customised



✓ MLMR

Customised : Tenure App



Challenges

Funding

Capacity Building - in country

Right TIP to Geospatial Information Management

Right Time

Minutes To Days To Months

Right Information

Simple Text Msg
To
Large - spatial Info

What is 'Right Time'
What is 'Right Information'
Who is the 'Right Person'
Are we in a position to generate Right Info'
Are we in a position to communicate to
'Right Person' at 'Right Time'

Right Person

Top Administrator
To
Common Man

THANK YOU